Create your own custom BART schedule at www.bart.gov.

For personalized help, call the BART Transit Information Center:

San Francisco (415) 989-BART

South Bay (650) 992-BART Berkeley, Oakland, San Leandro (510) 465-BART

Richmond, El Cerrito (510) 236-BART

Fremont, Union City, Castro Valley, Hayward (510) 441-BART

Contra Costa County (925) 676-BART

BART Transit Information Center Representatives are available to take your calls from 8 am to 6 pm, Monday through Friday.

You can also find connecting transit information by dialing 511 or visiting 511.org.

Other important phone numbers:

BART Police (510) 464-7000

Elevator Availability (510) 834-5438 or (888) 235-3828

TDD Service (510) 839-2220

Lost and Found (510) 464-7090

Ticket Exchange/ Refund Information (510) 464-6841

Information described in this document is subject to change without notice. Train schedules published in BART brochures do not anticipate service disruptions but are approximations for a normal trip. BART cannot assume responsibility for inconvenience, expense or damage resulting from errors in time estimates, delayed trains, fares, failure to make connections or shortage of equipment. Please verify all connecting transit information with respective service providers and venues prior to embarking on any of the destinations listed in this quide.



Printed on an FSC[®] certified paper. Please share or recycle this brochure.

Bay Area Rapid Transit District P.O. Box 12688 Oakland, CA 94604-2688

©BART 2018 05/18 100M



BART Destinations Guide



BART... and you're there



Traveling by BART is a fast, fun, and convenient way to explore the Bay Area.

The destinations in this guide are color-coded and arranged by region. All of the listings can be reached directly by BART, or by taking BART and an easy connection to other local transit services.

Take BART ... and you're there.




Table of Contents

RIDING BART

BART System Map BART Hours of Service BART Fares and Tickets

SAN FRANCISCO

16th St Mission 24th St Mission Balboa Park Civic Center/ UN Plaza Embarcadero 5-11

3 - 4

Glen Park Montgomery St Powell St

OAKLAND AND BERKELEY

12th St/Oakland 19th St/Oakland Ashby Coliseum Downtown Berkeley Fruitvale Lake Merritt MacArthur 12-14

North Berkeley Oakland Int'l Airport (OAK) Rockridge West Oakland

OTHER ALAMEDA COUNTY CITIES 15–16

Bay Fair Castro Valley Dublin/ Pleasanton Fremont Hayward San Leandro South Hayward Union City West Dublin/ Pleasanton Warm Springs/ South Fremont

CONTRA COSTA COUNTY CITIES 17–18

Antioch Concord El Cerrito del Norte El Cerrito Plaza Lafayette North Concord/ Martinez Orinda Pittsburg/Bay Point

Pittsburg Center Pleasant Hill/ Contra Costa Centre Richmond Walnut Creek

SOUTH BAY CITIES

Colma Daly City Millbrae San Bruno San Francisco Int'l Airport (SFO)

19-22

South San Francisco

BART Hours of Service

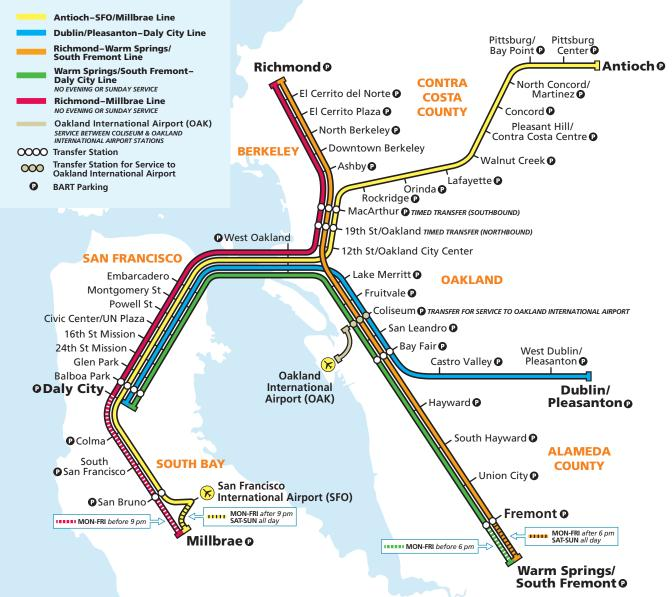
Weekdays (Monday–Friday) Saturdays Sundays and Holidays 4 am-Midnight 6 am-Midnight 8 am-Midnight

In many cases, BART service extends past midnight. For exact times on each route, see train schedules in stations, pick up a BART Fares and Schedules brochure at any BART station or visit www.bart.gov.

BART Fares and Tickets


Purchase BART tickets at ticket vending machines in stations. Ticket vending machines accept U.S. currency and debit/credit cards.

Ticket prices depend on your destination, so check posted fare charts and brochures at stations, or visit www.bart.gov for exact fares. Each person must have their own ticket. Children ages 4 and under ride free.



San Francisco

Stunning views, historic landmarks, culturally diverse cuisine and shopping — all spread throughout an eclectic mix of neighborhoods make San Francisco a world-class destination. There truly is something for everyone in this one-of-a-kind city.



SAN

FRANCISCO

and the San Francisco Museum of Modern Art

Colleges & Universities

Academy of Art University MONTGOMERY STREET BART: Walk 2 blocks

California College of the Arts

CIVIC CENTER BART: Muni 19 MONTGOMERY STREET BART: Muni 10

Golden Gate University

MONTGOMERY STREET BART: Walk 1 block

San Francisco Art Institute

MONTGOMERY STREET BART: Muni 30, walk 1 block

City College of San Francisco

BALBOA PARK BART: Muni 8, 29, 43, K or walk 2 blocks CIVIC CENTER BART: Muni J

San Francisco State University

DALY CITY BART: Muni 28 and free Campus Shuttle BALBOA PARK BART: Muni 29, M CIVIC CENTER BART: Muni M COLMA BART: SamTrans 122

UC Hastings College of the Law CIVIC CENTER BART: Walk 2 blocks

University of California, San Francisco CIVIC CENTER BART: Muni 6, 7, N

University of California, San Francisco–Mission **Bay Campus**

EMBARCADERO BART: Muni T **16TH STREET MISSION BART:** Muni 22, 55, UCSF Shuttle

University of San Francisco

POWELL STREET BART: Muni 5, 31

Entertainment Centers

American Conservatory Theater

POWELL STREET BART: Muni 27 or walk 3 blocks MONTGOMERY STREET BART: Muni 38 or walk 5 blocks

Bill Graham Civic Auditorium

CIVIC CENTER BART: Walk 2 blocks

Curran Theatre

POWELL STREET BART: Muni 27 or walk 3 blocks MONTGOMERY STREET BART: Muni 38 or walk 5 blocks

Davies Symphony Hall

CIVIC CENTER BART: Muni 21 or walk 3 blocks

Golden Gate Theatre

POWELL STREET BART: Walk 2 blocks

Great American Music Hall

CIVIC CENTER BART: Muni 19 MONTGOMERY STREET BART: Muni 38 or walk 6 blocks

Herbst Theatre/ Harold L. Zellerbach Rehearsal Hall

CIVIC CENTER BART: Muni 21 or walk 3 blocks

Marines' Memorial Theatre

POWELL STREET BART: Muni 27 or walk 6 blocks MONTGOMERY STREET BART: Muni 2, 3

Nob Hill Masonic Center

EMBARCADERO BART: Muni 1 or California Cable Car

Metreon

POWELL STREET BART: Walk 2 blocks

Orpheum Theatre CIVIC CENTER BART

SFJAZZ Center

CIVIC CENTER BART: Muni 21 and walk 1 block

War Memorial/ Performing Arts **Center/Veterans** Building

CIVIC CENTER BART: Muni 5 or walk 3 blocks

Warfield Theatre

POWELL STREET BART: Walk 1 block



Ferry Plaza Farmers' Market

EMBARCADERO BART: Year-round Monday-Friday 10:00 am to 6:00 pm, Saturdays 9:00 am to 5:00 pm

Heart of the City Farmers' Market

CIVIC CENTER BART: Year-round Sundays 7:00 am to 5:00 pm, Wednesdays 7:00 am to 5:30 pm



African-American **Historical and Cultural Society** POWELL STREET BART: Muni 5

Asian Art Museum

CIVIC CENTER BART: Walk 2 blocks

Cable Car Museum

POWELL STREET BART: Cable Car to Washington and Mason

California Academy of Sciences

POWELL STREET BART: Muni N. 44 GLEN PARK BART: Muni 44



San Francisco's Golden Gate Park is the home of the de Young Museum, the California Academy of Sciences, the Japanese Tea Garden, Strybing Arboretum and the Conservatory of Flowers, seen here

California Historical Society

MONTGOMERY STREET BART: Walk 3 blocks

Children's Creativity Museum POWELL STREET BART:

Walk 2 blocks

Chinese Culture Center

MONTGOMERY STREET BART: Muni 8

Chinese Historical Society

POWELL STREET BART: Powell-Hyde Cable Car, walk half a block; Muni 30, 45

Contemporary Jewish Museum

MONTGOMERY STREET BART: Walk 2 blocks POWELL STREET BART: Walk 1 block

de Young Museum

POWELL STREET BART: Muni 5, 44 GLEN PARK BART: Muni 44

Exploratorium

EMBARCADERO BART: Muni F or 15 minute walk

Fort Mason Center

MONTGOMERY STREET BART: Muni 30 and walk 2 blocks

Japantown

MONTGOMERY STREET BART: Muni 38

Legion of Honor Museum

MONTGOMERY STREET BART: Muni 38 EMBARCADERO BART: Muni 1

Mexican Museum

MONTGOMERY STREET BART: Muni 30 and transfer to 28

Moscone Convention Center

POWELL STREET BART: Walk 3 blocks

Museum of the African Diaspora

MONTGOMERY STREET BART: Walk 2 blocks POWELL STREET BART: Walk 2 blocks

Museum of Craft and Folk Art

POWELL STREET BART: Walk 3 blocks

Octagon House

MONTGOMERY STREET BART: Muni 45

Presidio Army Museum

DALY CITY BART: Muni 28 and transfer to PresidiGo Shuttle San Francisco Fire Department Memorial Museum MONTGOMERY STREET BART: Muni 2, 38

San Francisco History Room (in SF Main Public Library)

CIVIC CENTER BART: Walk 3 blocks

San Francisco International Airport Museum

SFO BART: International Airport Terminal–exhibits throughout the terminal

San Francisco Main Public Library

CIVIC CENTER BART: Walk 1 block

San Francisco Museum of Modern Art

MONTGOMERY STREET BART: Walk 2 blocks

San Francisco Maritime National Historic Park

CIVIC CENTER BART: Muni 19 POWELL STREET BART: Powell-Hyde Cable Car, Muni 30

The Walt Disney Family Museum

DALY CITY BART: Muni 28 and transfer to PresidiGo Shuttle CIVIC CENTER BART: Muni 28

Women's Building

16TH STREET MISSION BART: Walk 3 blocks

Yerba Buena Center for the Arts

MONTGOMERY STREET BART: Walk 3 blocks POWELL STREET BART: Walk 3 blocks

Parks & Zoos

Aquatic Park

POWELL STREET BART: Powell-Hyde Cable Car MONTGOMERY BART: Muni 30 EMBARCADERO BART: Muni F

Glen Canyon Park GLEN PARK BART: Muni 44

Golden Gate Park

GLEN PARK BART: Muni 44 CIVIC CENTER BART: Muni 5, 21, 7, N

John McLaren Park

BALBOA PARK BART: Muni 29

Lake Merced

BALBOA PARK BART: Muni 29 and transfer to 18 DALY CITY BART: SamTrans 122

Lincoln Park/Lands End

MONTGOMERY STREET BART: Muni 38 EMBARCADERO BART: Muni 1

Ocean Beach

CIVIC CENTER BART: Muni 5, L, N POWELL STREET: Muni 31

Presidio

DALY CITY BART: Muni 28 and transfer to PresidiGo Shuttle CIVIC CENTER BART: Muni 92

San Francisco Zoo

GLEN PARK BART: Muni 23 CIVIC CENTER BART: Muni L

Stern Grove

DALY CITY BART: Muni 28 GLEN PARK BART: Muni 23 CIVIC CENTER BART: Muni K, M



The Cannery at Del Monte Square

POWELL STREET BART: Powell-Hyde Cable Car MONTGOMERY BART: Muni 30, F EMBARCADERO BART: Muni F

Chinatown

MONTGOMERY STREET BART: Muni 30, 45 POWELL STREET BART: Cable Cars or walk several blocks

Clement Street

MONTGOMERY STREET BART: Muni 2, 38 EMBARCADERO BART: Muni 1

Embarcadero Center EMBARCADERO BART

Fisherman's Wharf

CIVIC CENTER BART: Muni F POWELL STREET BART: Muni F, Cable Cars MONTGOMERY STREET BART: Muni F EMBARCADERO BART: Muni F

Ghirardelli Square

SAN FRANCISCO

CIVIC CENTER BART: Muni 19, F POWELL STREET BART: Muni F, Powell/Hyde Cable Car MONTGOMERY STREET BART: Muni 30, F EMBARCADERO BART: Muni F

Hayes Valley

CIVIC CENTER BART: Muni 21 or walk 5 blocks

Japantown

MONTGOMERY STREET BART: Muni 2, 38

Maiden Lane

MONTGOMERY STREET BART: Walk 2 blocks POWELL STREET BART: Walk 2 blocks

Marina District

MONTGOMERY STREET BART: Muni 30

Mission District 24TH STREET BART 16TH STREET BART

North Beach

MONTGOMERY STREET BART: Muni 30, 45, 8 EMBARCADERO BART: Muni 41



The Cannery at Del Monte Square

POWELL STREET BART: Muni 30, Powell-Hyde Cable Car MONTGOMERY STREET BART: Muni 30, F EMBARCADERO BART: Muni F CIVIC CENTER BART: Muni 19

Castro Street

CIVIC CENTER BART: Muni F, K, L, M

Chinatown

MONTGOMERY STREET BART: Muni 30, 45 POWELL STREET BART: Cable Cars or walk several blocks

Clement Street

MONTGOMERY STREET BART: Muni 2, 38 EMBARCADERO BART: Muni 1

Crocker Galleria MONTGOMERY STREET BART

Downtown San Francisco POWELL STREET BART

Embarcadero Center EMBARCADERO BART

Fisherman's Wharf

CIVIC CENTER BART: Muni F POWELL STREET BART: Muni F, Cable Cars



Explore Fisherman's Wharf and take a ferry for a tour of Alcatraz Island

MONTGOMERY STREET BART: Muni F EMBARCADERO BART: Muni F

Ghirardelli Square

CIVIC CENTER BART: Muni 19, F POWELL STREET BART: Muni F, Powell/Hyde Cable Car MONTGOMERY STREET BART: Muni 30, F EMBARCADERO BART: Muni F

Haight Street

CIVIC CENTER BART: Muni 6, 7

Japantown

MONTGOMERY STREET BART: Muni 2, 38

North Beach

MONTGOMERY STREET BART: Muni 8, 30, 45 EMBARCADERO BART: Muni 41 Polk Street CIVIC CENTER BART: Muni 19

Stonestown Galleria

COLMA BART: SamTrans 122 DALY CITY BART: Muni 28 BALBOA PARK BART: Muni 29, M CIVIC CENTER BART: Muni M

Union Square

POWELL STREET BART: Walk 2 blocks

Union Street MONTGOMERY STREET BART: Muni 45 EMBARCADERO BART: Muni 41

Westfield San Francisco Centre POWELL STREET BART



Downtown San Francisco's Union Square

Special Interest

Alcatraz Island EMBARCADERO BART: Muni F to Pier 33 to ferry service

Hyde Street Pier

MONTGOMERY STREET BART: Muni 30

Coit Tower/ Telegraph Hill

MONTGOMERY STREET BART: Muni 30 and walk 5 blocks

Fisherman's Wharf Pier 39, 41, 43 1/2 EMBARCADERO BART: Muni F

Golden Gate Bridge

EMBARCADERO BART: Golden Gate Transit 76X, 28, 92 DALY CITY BART: Muni 28

San Francisco Ferry Building

EMBARCADERO BART: Ferries to and from Larkspur, Sausalito, Tiburon, Alameda, Oakland and Vallejo

San Francisco Visitors' Information Center POWELL STREET BART



AT&T Park

EMBARCADERO BART: Muni T (seven days a week), Muni N (weekdays only) MONTGOMERY STREET BART: Muni 10 POWELL STREET BART: Muni 30, 45

Boxer Stadium

BALBOA PARK BART: Muni J and walk 2 blocks

Yerba Buena Ice Skating & Bowling Center

POWELL STREET BART: Walk 3 blocks



Golden Gate Ferry (to Marin)

EMBARCADERO BART: Walk 1 block to Ferry Building

Harbor Bay Ferry (to Alameda)

EMBARCADERO BART: Walk 1 block to Ferry Building

Vallejo Ferry EMBARCADERO BART: Walk 1 block to Ferry Building

San Francisco International Airport SFO BART



The San Francisco Ferry Building

Oakland and Berkeley

Berkeley is home to the oldest school in the University of California system, and the birthplace of California Cuisine. In Oakland, a vibrant arts and merchant community has fueled a revitalization of the Uptown area, with galleries, food trucks and the popular "First Fr<u>iday" event.</u>

Colleges & Universities

Berkeley City College DOWNTOWN BERKELEY BART: Walk 1 block

California College of the Arts ROCKRIDGE BART: AC 51A



University of California at Berkeley campus

Holy Names University FRUITVALE BART: AC 54

Laney College LAKE MERRITT BART: Walk 1 block

Merritt College FRUITVALE BART: AC 54

Mills College COLISEUM BART: AC 45

Patten University FRUITVALE BART: AC 20, 21, 54

Samuel Merritt University MACARTHUR BART: AC 6 or ABSMC Shuttle

University of California, Berkeley

DOWNTOWN BERKELEY BART: Walk 1 block to campus or take shuttle in front of Bank of America



Berkeley Repertory Theatre DOWNTOWN BERKELEY BART: Walk 1 block

Black Repertory Theater ASHBY BART: Walk 1 block

Fox Theater 19TH STREET/OAKLAND BART

Greek Theatre

DOWNTOWN BERKELEY BART: AC 52, walk 1 block to campus

Paramount Theatre 19TH STREET/OAKLAND BART: Walk 1 block

Zellerbach Auditorium

DOWNTOWN BERKELEY BART: AC 51B, walk 1 block to campus



Berkeley Farmers' Market

DOWNTOWN BERKELEY BART: Saturdays 10:00 am to 3:00 pm

Jack London Square Farmers' Market

12TH STREET/OAKLAND CITY CENTER BART: AC 72, 72M, 72R Sundays 9:00 am to 2:00 pm

Old Oakland Farmers' Market

12TH STREET/OAKLAND CITY CENTER BART: Walk 3 blocks Fridays 8:00 am to 2:00 pm



Berkeley Art Museum, Pacific Film Archive DOWNTOWN BERKELEY BART: Walk 1 block

Habitot Children's Museum DOWNTOWN BERKELEY

BART: Walk 1 block

Judah I. Magnes Museum DOWNTOWN BERKELEY BART: Walk 1 block

La Peña Cultural Center ASHBY BART: Walk 2 blocks

Lawrence Hall of Science

DOWNTOWN BERKELEY BART: AC 65, UC Shuttle

Museum of Children's Art

12TH STREET/OAKLAND CITY CENTER BART: Walk 4 blocks

Oakland Convention Center 12TH STREET/OAKLAND

12TH STREET/OAKLAND CITY CENTER BART

Oakland Museum of California LAKE MERRITT BART: Walk 2 blocks

Parks & Zoos

Berkeley Aquatic Park ASHBY BART: AC 80, 81 BERKELEY BART: AC 51B

Berkeley Marina DOWNTOWN BERKELEY BART: AC 51B

Lake Merritt/ Children's Fairyland 19TH STREET/OAKLAND BART: AC 12 or walk 6 blocks

Oakland Zoo in Knowland Park COLISEUM BART: AC 46

Tilden Regional Park

DOWNTOWN BERKELEY BART: AC 65 (weekdays), AC 67 (weekends), and 6 minute walk

Restaurant Districts

Chinatown

12TH STREET/OAKLAND CITY CENTER BART: AC 1 or walk 4 blocks LAKE MERRITT BART: AC 51A



Lake Merritt and the Oakland skyline

College Avenue ROCKRIDGE BART

Solano Avenue DOWNTOWN BERKELEY BART: AC 18

Telegraph Avenue DOWNTOWN BERKELEY BART: AC 1, 6



Chinatown

12TH STREET/OAKLAND CITY CENTER BART: AC 51A or walk 4 blocks LAKE MERRITT BART: AC 51A

Downtown Oakland

19TH STREET/OAKLAND BART 12TH STREET/OAKLAND CITY CENTER BART

Eastmont Town Center COLISEUM BART: AC 73

Fourth Street DOWNTOWN BERKELEY BART: AC 51B

Fruitvale Village

Jack London Square

12TH STREET/OAKLAND CITY CENTER BART: AC 72, 72M, 72R, 'B' Broadway Shuttle

Rockridge ROCKRIDGE BART



Dunsmuir-Hellman Historic Estate COLISEUM BART: AC 45 and short walk



California Memorial Stadium DOWNTOWN BERKELEY BART: AC 36, 52, 79, 80 (special football service for home games)

Golden Gate Fields

NORTH BERKELEY BART: Free shuttle during track season OAKLAND AND BERKELEY



Oakland's Fox Theater

Oakland Ice Center 19TH STREET/OAKLAND BART: Walk 1 block

O.co Coliseum COLISEUM BART

Oracle Arena COLISEUM BART



Alameda/Oakland Ferry 12TH STREET/OAKLAND CITY CENTER BART: AC 72, 72M, 72R

Oakland Jack London Amtrak

12TH STREET/OAKLAND CITY CENTER BART: AC 72, 72M, 'B' Broadway Shuttle

Oakland Coliseum Amtrak COLISEUM BART

Oakland International Airport

COLISEUM BART: Transfer at Coliseum Station platform to shuttle trains

Other Alameda County Cities

The East Bay Regional Park District's network of 65 parks is enjoyed by visitors and residents alike, many of whom access the parks by using public transit and bike paths. A wide variety of shopping centers offer treasure hunting and bargain buys.



College of Alameda 12TH STREET/OAKLAND CITY CENTER BART: AC 20, 51A

California State University, East Bay HAYWARD BART: AC 60, 94

Chabot College HAYWARD BART: AC 22 SOUTH HAYWARD BART: AC 22 BAY FAIR BART: AC 97

Las Positas College DUBLIN/PLEASANTON BART: Wheels 30R

Ohlone College, Newark Center FREMONT BART: AC 217



Entertainment Centers

Amador Theater DUBLIN PLEASANTON BART: Wheels 10R to Amador High School



Castro Valley Farmers' Market CASTRO VALLEY BART: Saturdays 10:00 am to 2:00 pm

Fremont Centerville Farmers' Market FREMONT BART: AC 99, U Saturdays 9:00 am to 1:00 pm Hayward Farmers' Market HAYWARD BART: Saturdays 9:00 am to 1:00 pm



Hayward Arts Council Gallery HAYWARD BART: Walk 6 blocks

Hayward Historical Society HAYWARD BART: AC 48

Museum on Main DUBLIN/PLEASANTON BART: Wheels 8, 10R



Ardenwood Historic Farm UNION CITY BART: AC 200

Bishop Ranch Regional Preserve DUBLIN/PLEASANTON BART: County Connection 36

Don Castro Regional Recreation Area HAYWARD BART: AC 95

Emeryville Marina MACARTHUR BART: Emery Go Round free shuttle

Fremont Central Park/ Lake Elizabeth FREMONT BART: AC 215, 239 Hayward Japanese Gardens HAYWARD BART: AC 48

Kennedy Park SAN LEANDRO BART: AC 85 BAY FAIR BART: AC 97 HAYWARD BART: AC 85

San Leandro Marina SAN LEANDRO BART: AC 89

Shadow Cliffs Regional Park DUBLIN/PLEASANTON BART: Wheels 10R

Vallejo Mill Historical Park FREMONT BART: AC 217, 232



Castro Village Shopping Center CASTRO VALLEY BART: AC 32, 48, or walk 2 blocks

Downtown Hayward HAYWARD BART: Walk 1 block

Downtown Pleasanton DUBLIN/PLEASANTON BART: Wheels 8, 10R to Main Street

Shopping Centers

Alameda South Shore Center FRUITVALE BART: AC 20, 21

Bay Street MACARTHUR BART: Emery Go Round free shuttle

Bayfair Center BAY FAIR BART

Castro Village Shopping Center CASTRO VALLEY BART: AC 32, 48, or walk 2 blocks

Downtown Hayward HAYWARD BART: Walk 1 block

Downtown Pleasanton DUBLIN/PLEASANTON BART: Wheels 8, 10R to Main Street Emeryville

MACARTHUR BART: AC 57 or Emery Go Round free shuttle

Fremont Hub

FREMONT BART: AC 99, 200, 251, U

Marina Square SAN LEANDRO BART: AC 75

New Park Mall FREMONT BART: AC 200, 212, 216

Old Town Niles FREMONT BART: AC 215, 232

Pacific Commons Shopping Center FREMONT BART: AC 212

Southland Mall HAYWARD BART: AC 22, 86, 386

Stoneridge Shopping Center

WEST DUBLIN/PLEASANTON BART: Pedestrian walkway to Pleasanton side

Union Landing Shopping Center UNION CITY BART: Union City Transit 97, AC 1, 3, 5



Alameda County Fairgrounds DUBLIN/PLEASANTON BART: Wheels 8

Lawrence Livermore National Laboratory DUBLIN/PLEASANTON BART: Wheels 20X, walk 1 block



Centerville Station FREMONT BART: AC 99, 216

Emeryville Amtrak MACARTHUR BART: AC 57 or Emery Go Round free shuttle

Contra Costa County Cities

Combining urban amenities with small town charm, this region reflects a unique Bay Area lifestyle. The Lindsay Wildlife Museum has taught generations of kids about wildlife rehabilitation and to love and protect California native species.



University, East Bav-

Concord Campus

Campus Shuttle

BART: AC 72, 76

Connection 20

76, 376

WALNUT CREEK BART:

County Connection 93X

CONCORD BART: Concord

Contra Costa College

RICHMOND BART: AC 71,

EL CERRITO DEL NORTE

Diablo Valley College

CONCORD BART: County

County Connection 9, 18

University, Pleasant Hill

PLEASANT HILL BART:

John F. Kennedy

PLEASANT HILL BART:

County Connection 9

Tri Delta 380, 391

Connection 6

Connection 6

California

Los Medanos College

Saint Mary's College

LAFAYETTE BART: County

Centers

Shakespeare Theatre

Bruns Amphitheater

ORINDA BART: Free Shuttle

Entertainment

ORINDA BART: County

PITTSBURG/BAY POINT BART:

Contra Costa Civic Theatre

EL CERRITO DEL NORTE BART: AC 72, 72M, 72R, walk 5 blocks

El Campanil Theatre

ANTIOCH BART: Tri Delta 387, 392 weekends, walk 2 blocks

Lesher Center for the Arts

WALNUT CREEK BART: County Connection 2, 4 or walk 4 blocks

Farmers' Markets

Orinda Farmers' Market ORINDA BART: Saturdays, May-November, 9:00 am to 1:00 pm

Walnut Creek Farmers' Market WALNUT CREEK BART:

Sundays 9:00 am to 1:00 pm

Museums & Culture

California State Railroad Museum

RICHMOND BART: Amtrak Capitol Corridor to Sacramento Station, walk 2 blocks

Lindsay Wildlife Museum

PLEASANT HILL BART: County Connection 9 and short walk

Rosie the Riveter National Historic Park RICHMOND BART: AC 74

Parks & Zoos

Arlington Park EL CERRITO DEL NORTE BART: AC 7

Carquinez Strait Regional Shoreline

NORTH CONCORD/MARTINEZ BART: Tri Delta 200 PLEASANT HILL BART: County Connection 18 CONCORD BART: County Connection 16,19

Contra Loma Regional Park

ANTIOCH BART: Tri Delta 38, 394 weekends

Discovery Kingdom

EL CERRITO DEL NORTE BART: SolTrans 80, then 5 or BARTLink

Heather Farm Park

WALNUT CREEK BART: County Connection 1, 7 PLEASANT HILL BART: County Connection 7

John F. Kennedy Park EL CERRITO PLAZA BART:

AC 76, 376

Kennedy Grove Regional Recreation Area

RICHMOND BART: AC 74, walk half a mile to the park

Miller/Knox Regional Shoreline RICHMOND BART: AC 72M

ICHINOND DAM. AC 721

Newhall Community Park CONCORD BART: County Connection 10

Point Pinole Regional Shoreline Richmond BART: AC 71, 376

Waterworld

CONCORD BART: County Connection 20, 91X

Wildcat Canyon Regional Park EL CERRITO DEL NORTE BART:

AC 7, 72R



Downtown Martinez

PLEASANT HILL BART: County Connection 18 CONCORD BART: County Connection 16, 19 RICHMOND BART: Amtrak Capitol Corridor/ Martinez Station

Downtown Walnut Creek

WALNUT CREEK BART: County Connection 1, 2, 4, 5 or free Route 4 Shuttle

El Cerrito Plaza EL CERRITO PLAZA BART

Hilltop Mall

EL CERRITO DEL NORTE BART: WestCAT J, JL, AC 72

Sunvalley Shopping Center

CONCORD BART: County Connection 20 PLEASANT HILL BART: County Connection 9

The Willows Shopping Center

CONCORD BART: County Connection 20



Contra Costa County Fairgrounds ANTIOCH BART: Tri Delta 387, 392 weekends

John Muir National Historical Site

CONCORD BART: County Connection 16



Richmond Capitol Corridor Amtrak RICHMOND BART

17

South Bay Cities

The South Bay is the gateway to the innovation, creativity and drive that changed the world: Silicon Valley. The San Francisco International Airport BART Station provides seamless access to the International Terminal, taking you anywhere in the Bay Area ... and anywhere in the world.



Stanford University in Palo Alto

Colleges & Universities

Santa Clara University

MILLBRAE BART: Caltrain to Santa Clara Station, walk 2 blocks

San Jose State University

MILLBRAE BART: Caltrain to Diridon Station, VTA DASH Shuttle

Skyline College

COLMA BART: SamTrans 121, 140 DALY CITY BART: SamTrans 121 SAN BRUNO BART: SamTrans 140

Stanford University

MILLBRAE BART: Caltrain to Palo Alto Station, Marguerite Shuttle



Fox Theatre

MILLBRAE BART: Caltrain to Redwood City Station, walk 3 blocks

San Jose Repertory Theatre

MILLBRAE BART: Caltrain to Diridon Station, VTA DASH Shuttle, VTA 64

Farmers' Markets

Belmont Farmers' Market

MILLBRAE BART: Caltrain to Belmont Station, walk 2 blocks Sundays 9:00 am to 1:00 pm

Mountain View Farmers' Market

MILLBRAE BART: Caltrain to Mountain View Station parking lot Sundays 9:00 am to 1:00 pm

Redwood City Farmers' Market

MILLBRAE BART: Caltrain to Redwood City Station, walk 2 blocks Saturdays, April-November 8:00 am to 12:00 pm

Museums & Culture

Cantor Arts Center

MILLBRAE BART: Caltrain to Palo Alto Station, Marguerite Shuttle

Children's Discovery Museum

MILLBRAE BART: Caltrain to Diridon Station, VTA DASH Shuttle

De Saisset Museum (Santa Clara University)

MILLBRAE BART: Caltrain to Santa Clara Station, walk 4 blocks



A hands-on exhibit at The Tech Museum in San Jose

Louis A. Turpen Aviation Museum

SFO BART: International Airport Terminal

Museum of American Heritage

MILLBRAE BART: Caltrain to Palo Alto Station, walk 3 blocks, VTA 35

Peninsula Museum of Art

MILLBRAE BART: SamTrans KX or walk 6 blocks

San Jose Center for the Performing Arts

MILLBRAE BART: Caltrain to Diridon Station, VTA DASH Shuttle, walk 2 blocks

San Jose Convention Center

MILLBRAE BART: Caltrain to Diridon Station, VTA Light Rail, VTA DASH Shuttle

San Jose Museum of Art

MILLBRAE BART: Caltrain to Diridon Station, VTA DASH Shuttle, walk 2 blocks

San Jose Museum of Quilts and Textiles

MILLBRAE BART: Caltrain to Diridon Station, VTA DASH Shuttle, walk 2 blocks

San Mateo County History Museum

MILLBRAE BART: Caltrain to Redwood City Station, walk 3 blocks South San Francisco Conference Center SOUTH SAN FRANCISCO BART: Take shuttle bus to center OUTH

BAY CITIES

South San Francisco Historical Society Museum

SOUTH SAN FRANCISCO BART: SamTrans 131

The Tech Museum

MILLBRAE BART: Caltrain to Diridon Station, walk 6 blocks or VTA Dash Shuttle FREMONT BART: VTA 181 to downtown, walk 2 blocks, VTA Dash Shuttle



California's Great America

WARM SPRINGS/SOUTH FREMONT BART: VTA 180, connect to VTA Light Rail

Central Park

MILLBRAE BART: SamTrans 43

Esplanade Beach (Pacifica)

DALY CITY BART: SamTrans 110, 112

Junipero Serra Park

SAN BRUNO BART: SamTrans 141, walk 2 blocks

San Bruno Mountain State Park COLMA BART: SamTrans 130



California's Great America amusement park in Santa Clara

Twin Pines Park

MILLBRAE BART: Caltrain to Belmont Station, walk 4 blocks

Restaurant Districts

Broadway Avenue (Burlingame)

MILLBRAE BART: Caltrain to Burlingame Station

Broadway Avenue (Millbrae) MILLBRAE BART: SamTrans 43

Downtown Palo Alto

MILLBRAE BART: Caltrain to Palo Alto Station, walk 1 block

Downtown San Mateo

MILLBRAE BART: Caltrain to San Mateo Station, walk 3 blocks to 3rd/4th Avenues

Old Bayshore (Millbrae)

MILLBRAE BART: Walk 4 blocks



280 Metro Center COLMA BART: SamTrans 120

Downtown Millbrae/ Broadway MILLBRAE BART: Walk 3

MILLBRAE BART: Walk 3 blocks

Downtown San Mateo MILLBRAE BART: Caltrain

to San Mateo Station, walk 3 blocks to 3rd/4th Avenues

The Great Mall WARM SPRINGS/SOUTH FREMONT BART: VTA 180

Hillsdale Shopping Center

MILLBRAE BART: Caltrain to Hillsdale Station, walk 1 block

San Bruno Towne Center SAN BRUNO BART: Walk 2 blocks

Serramonte Center

COLMA BART: SamTrans 121, 122

The Shops at Tanforan SAN BRUNO BART

Stanford Shopping Center

MILLBRAE BART: Caltrain to Palo Alto Station, walk 4 blocks



Burlingame Railroad Station

MILLBRAE BART: Caltrain to Burlingame Station

Colma Cemeteries

COLMA BART: SamTrans 130

San Mateo County Event Center

MILLBRAE BART: Caltrain to Hillsdale Station, walk 5 blocks



Cow Palace BALBOA PARK BART: Muni 8X (all day), 8AX (peak hours only) CIVIC CENTER BART:

Muni 9

Levi's Stadium FREMONT BART: VTA 251

SAP Center at San Jose FREMONT BART: VTA 181, walk 1 block MILLBRAE BART: Caltrain to Diridon Station RICHMOND BART: Amtrak Capitol Corridor to Diridon Station

Stanford Stadium

MILLBRAE BART: Caltrain to Stanford Station, walk 2 blocks (stadium station is a special event stop only)



Mineta San Jose International Airport

MILLBRAE BART: Caltrain to Santa Clara Station, transfer to VTA's Airport Flyer, Route 10



Burlingame Railroad Station, built in 1894, is listed on the National Register of Historic Places